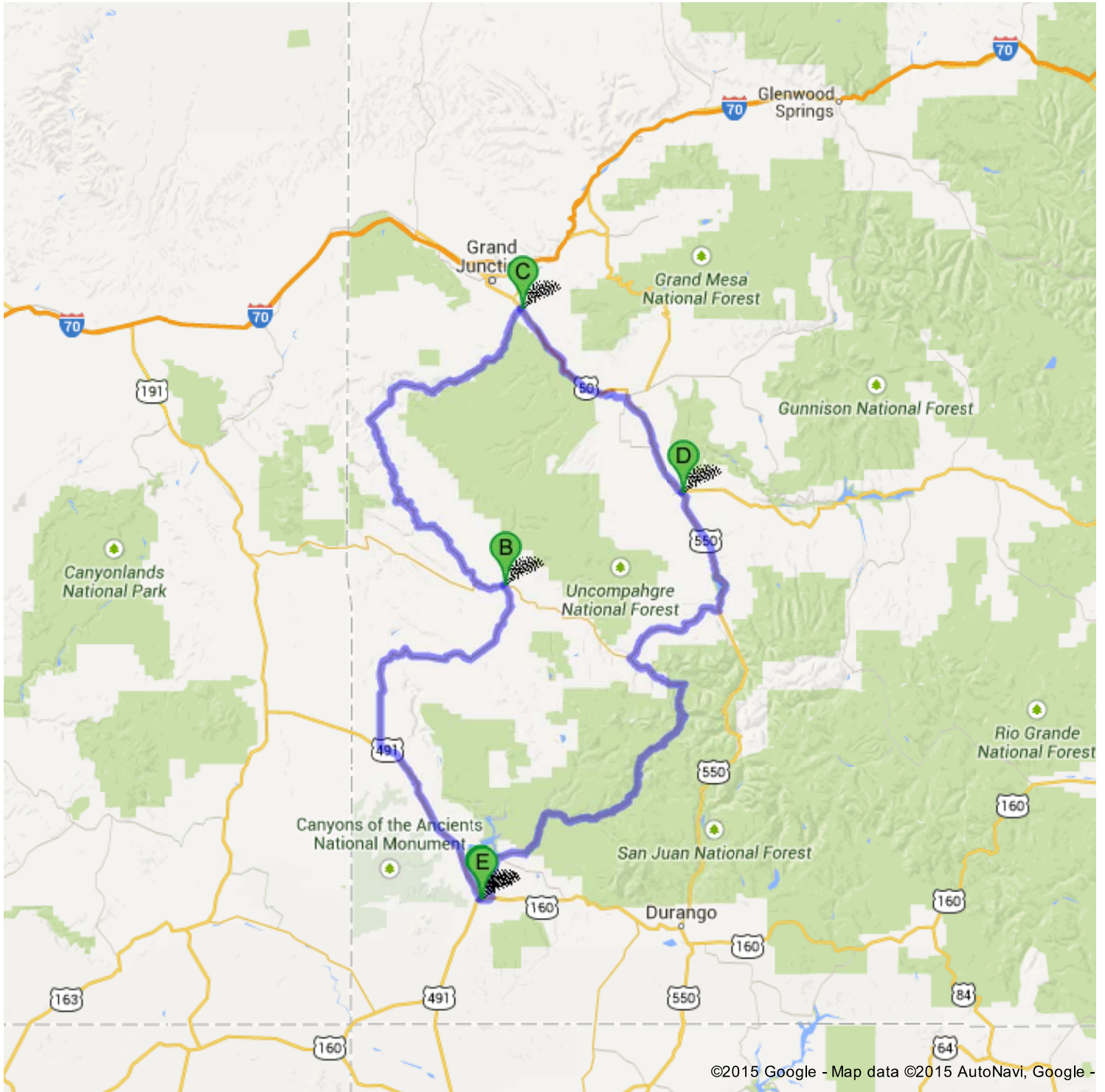






Directions to W Main St
376 mi – about 7 hours 9 mins




 N Broadway

 1. Head **northeast** on **US-491 N/N Broadway** toward **N Pinon Dr** go 36.6 mi
Continue to follow US-491 N total 36.6 mi
About 36 mins

 2. Turn right onto **CO-141 N** go 56.5 mi
About 57 mins total 93.1 mi

Total: **93.1 mi** – about **1 hour 33 mins**


 CO-141 N total 0.0 mi

 3. Head **northwest** on **CO-141 N** toward **CO-145 S** go 0.1 mi
total 0.1 mi

 4. Turn left to stay on **CO-141 N** go 97.4 mi
About 2 hours 3 mins total 97.5 mi

Total: **97.5 mi** – about **2 hours 4 mins**

 CO-141 N total 0.0 mi

 5. Head **northeast** on **CO-141 N** toward **Desert Rd** go 0.1 mi
total 0.1 mi

 6. Take the 2nd right onto **US-50 E** go 23.8 mi
About 22 mins total 23.9 mi

 7. Turn right onto **G50 Rd** go 2.3 mi
About 3 mins total 26.2 mi

8. Continue onto **G Rd** go 0.6 mi
About 52 secs total 26.8 mi

 9. Turn left onto **G Rd/Sawmill Mesa Rd** go 1.6 mi
Continue to follow G Rd total 28.4 mi
About 3 mins

10. Continue onto **W 5th St** go 0.5 mi
About 2 mins total 28.9 mi


 11. Turn right onto **US-50 E/Main St** go 20.5 mi
Continue to follow US-50 E total 49.5 mi
About 21 mins

12. Continue onto **N Townsend Ave** go 0.9 mi
About 2 mins total 50.4 mi

Total: **50.4 mi** – about **53 mins**

 N Townsend Ave total 0.0 mi

13. Head **southeast** on **N Townsend Ave** toward **W Main St** go 2.6 mi
About 5 mins total 2.6 mi

 14. Continue onto **US-550 S** go 23.7 mi
About 24 mins total 26.2 mi

 15. Turn right onto **CO-62 W/Sherman St** go 23.3 mi
Continue to follow CO-62 W total 49.5 mi
About 26 mins

 16. Turn left onto **CO-145 S** go 12.7 mi
About 16 mins total 62.3 mi

17. At the traffic circle, take the **1st** exit and stay on **CO-145 S** go 70.8 mi



About 1 hour 24 mins

total 133 mi



18. Turn right onto **E Main St**
About 5 mins

go 2.1 mi
total 135 mi

Total: 135 mi – about 2 hours 40 mins



W Main St

These directions are for planning purposes only. You may find that construction projects, traffic, weather, or other events may cause conditions to differ from the map results, and you should plan your route accordingly. You must obey all signs or notices regarding your route.

Map data ©2015 Google

Directions weren't right? Please find your route on maps.google.com and click "Report a problem" at the bottom left.