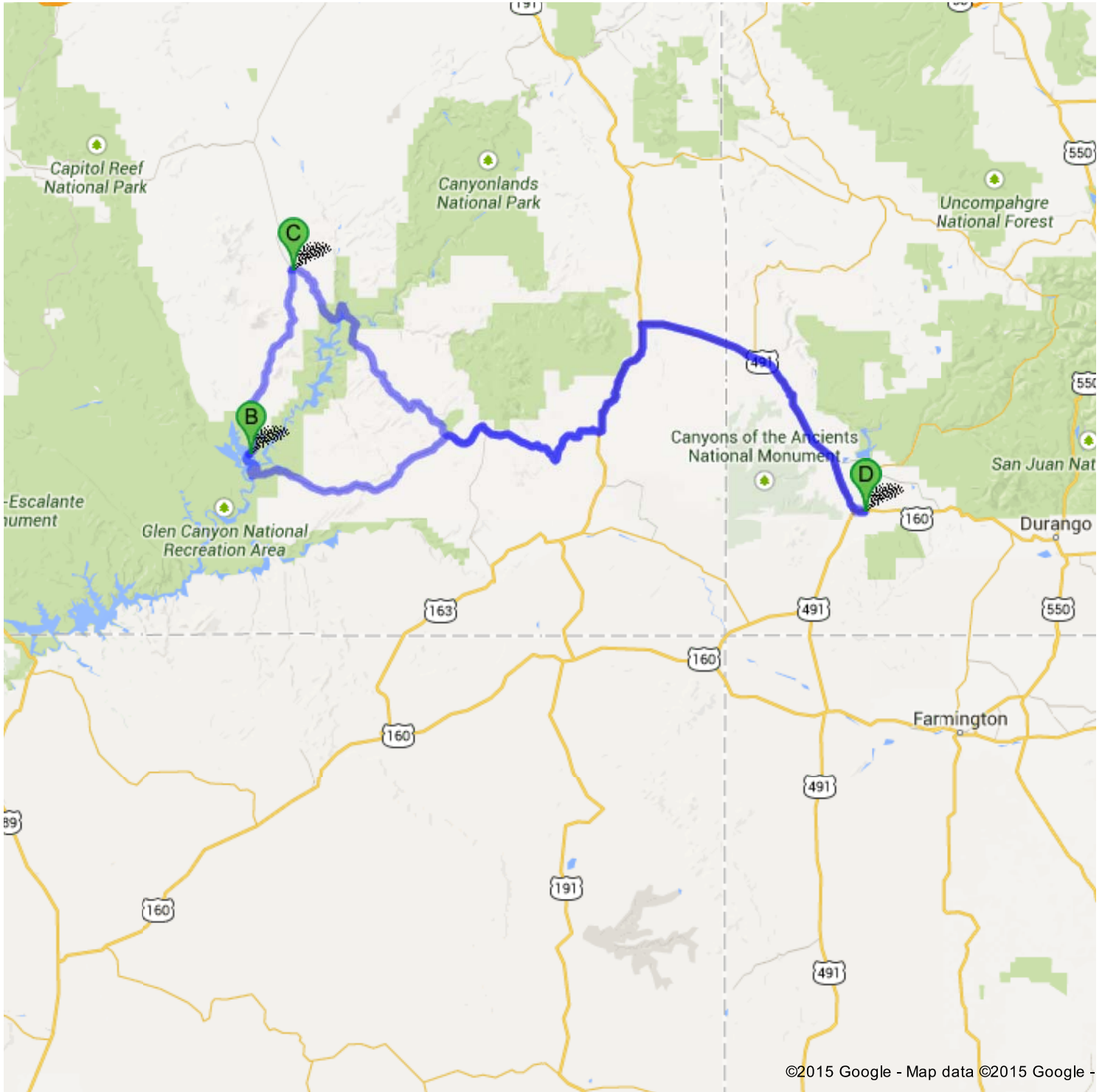






**Directions to Hawkins St**  
398 mi – about 7 hours 47 mins





 E Main St

1. Head **southwest** on **E Main St** toward **Cactus St** go 1.7 mi  
total 1.7 mi  
About 4 mins
-  2. Slight right onto **N Pinon Dr** go 0.4 mi  
total 2.0 mi  
About 50 secs
-  3. Merge onto **US-491 N/N Broadway** go 59.8 mi  
total 61.8 mi  
Continue to follow US-491 N  
Entering Utah  
About 58 mins
-  4. Turn left onto **US-191 S/S Main St** go 20.6 mi  
total 82.5 mi  
Continue to follow US-191 S  
About 21 mins
-  5. Turn left onto **US-191 S/S Main St** go 4.0 mi  
total 86.5 mi  
Continue to follow US-191 S  
About 5 mins
-  6. Turn right onto **UT-95 N** go 37.8 mi  
total 124 mi  
About 40 mins
-  7. Turn left onto **UT-276 W** go 47.9 mi  
total 172 mi  
About 58 mins
-  8. Take the **UT-276** ferry go 3.8 mi  
total 176 mi  
**Toll road**  
About 35 mins


**Total: 176 mi – about 3 hours 42 mins**

 UT-276







total 0.0 mi

-  9. Head **northeast** on **UT-276** go 108 ft  
total 108 ft  
**Toll road**
-  10. Continue straight to stay on **UT-276** go 40.5 mi  
total 40.5 mi  
About 55 mins

**Total: 40.5 mi – about 55 mins**

 UT-276 W

total 0.0 mi

-  11. Head **northeast** on **UT-276 W** toward **UT-95 N** go 499 ft  
total 499 ft
-  12. Turn right onto **UT-95 S** go 95.2 mi  
total 95.3 mi  
About 1 hour 39 mins
-  13. Turn left onto **US-191 N** go 4.0 mi  
total 99.3 mi  
About 7 mins
-  14. Turn right onto **E Center St** go 0.1 mi  
total 99.5 mi
-  15. **E Center St** turns slightly left and becomes **US-191 N/N Grayson Pkwy** go 20.5 mi  
total 120 mi  
Continue to follow US-191 N  
About 21 mins
-  16. Turn right onto **US-491 S/E Center St** go 59.5 mi  
total 180 mi  
Continue to follow US-491 S  
Entering Colorado  
About 58 mins
17. Turn left onto **W Empire St** go 0.9 mi

 About 2 mins total 180 mi

 18. Turn right onto **N Mildred Rd** go 0.5 mi  
About 1 min total 181 mi

 19. Take the 2nd left onto **E Main St** go 0.8 mi  
About 2 mins total 182 mi

 20. Turn right onto **Hawkins St** go 49 ft  
total 182 mi

**Total: 182 mi – about 3 hours 10 mins**

 **Hawkins St**

These directions are for planning purposes only. You may find that construction projects, traffic, weather, or other events may cause conditions to differ from the map results, and you should plan your route accordingly. You must obey all signs or notices regarding your route.

Map data ©2015 Google

Directions weren't right? Please find your route on [maps.google.com](https://maps.google.com) and click "Report a problem" at the bottom left.